

## The Improvement of National Road No.12 Section Thakhek-Na Phao Project

## 1. Project Information

Project Name:	The Improvement of National Road No.12 Section Thakhek-Na Phao Project			
Project No:	-			
Country:	Lao PDR			
Sector(s):	- Transportation Linkage			
	- Facilitate Trade and Investment			
Year of Approval:	FY2024			
Executing Agency:	Department of Roads, Ministry of Public Works and Transport (MPWT) Lao PDR			
Scope of Works:	Project starts at the junction of the R13, at Km. 17 to Nhommalath, Boulapha and ends at Na			
	Phao, the crossing point of Lao PDR, opposite the international crossing point,			
	Quang Binh Province, Vietnam. The total distance is 147 Km. The guidelines and scope of			
	operations are as follows;			
	1. Improve physical and geometric design in conformity to the Asian Highway (standard class			
	<ul><li>2-3 which is 2 lanes wide.</li><li>2. Enhance border office buildings, loading and unloading yards, and public utility system at the checkpoint.</li></ul>			
				ıblic utility system at
	3. Renovation of the lighting system at intersections in communities, drainage system,			
	installation of safety equipment at hazardous points.  4. Development of tourist facilities.			
Budget Allocation	Category	Loan	Contract	Contract Allocation
(Thai Baht: THB):		Allocation	Allocation	(VO)
	- Civil Works	1,676,000,000	N/A	N/A
	- Civil Works under the Loan	1,584,937,000		
	- Civil Works under the Grant	91,063,000		
	- Consulting Services	51,000,000		
	- Administrative Cost	20,000,000		
	- Contingencies	84,000,000		
	- Management Fee	2,747,000		
	Total	1,833,747,000	N/A	N/A

#### Financial Assistance (FA) Project Fact Sheet (Status as of April 2024)



Loan Condition:	- Interest Rate	1.75 per annum
	- Loan Period	30 years (including 7 years of grace period)
	- NEDA's Management Fee	0.15% of the Loan amount
	- Interest/ Principal Payment Dates	20 May and 20 November
	- Civil Work Contractor and Consultant	Thai nationality
	- Eligible goods, equipment and servic	Not less than 50% of the total Project Cost
	project purchased from Thailand	
	- Applicable Law	Thailand
Construction Period:	36 Months	

#### 2. Project Objectives/ Benefits

#### Objectives:

To improve National Road No.12 Section Thakhek-Na Phao (R12).

R12 is an important link in the central Lao PDR for the Greater Mekong Sub-region (GMS). It plays an important role in economic and development linkage of Thailand, Lao PDR, Vietnam and China. It is a trading gateway from Northeastern Thailand to Vietnam and China. R12 runs the shortest distance compared with R8 and R9 for the East-West Economic Corridor (EWEC) to make communication network in the Greater Mekong Sub-region more complete.

#### Benefits:

- 1. Supporting an important role of R12 which play an important link in the central Lao PDR for the Greater Mekong Sub-region (GMS). It plays an important role in economic and development linkage of Thailand, Lao PDR, Vietnam and China.
- 2. Encouraging people to travel across countries, supporting cultural exchanges and maintain international relations between people/countries.
- 3. Creating commerce opportunities for Thai and foreign investors in/around the project area and distributing an income to Thai nationality manufacturers of by using construction materials/equipment from Thailand.
- 4. Direct benefits to people in the area who transport goods. Moreover, the project support people to transport faster and more safely.
- Indirect benefits in making a living from trade, investment, and tourism that results in a better quality of life for people in the area.
- 5. Saving time on international shipping and customs clearance.



### 3. Key Dates

Loan Approval:	18 April 2024	Loan Signing:	N/A
Loan Effectiveness:	N/A	Restructuring (if any):	N/A
Original Closing:	N/A	Revised Closing (if any):	N/A

### 4. Disbursement Summary (Status as of April 2024)

Net Commitment:	N/A	Revised Amount (if any):	N/A
Disbursed Amount:	N/A	Disbursement:	N/A
Undisbursed Balance:	N/A	Disbursement Ratio:	N/A
Cumulative Thai good	N/A	Thai good and service	N/A
and service usage:		usage:	

### 5. Project Implementation (Status as of April 2024)

On April 18, 2024, Thai's Cabinet has approved financial assistance to Lao PDR for "The Improvement of National Road No.12 Section Thakhek-Na Phao Project". Currently, NEDA is in the process of making an appointment with Lao PDR to conduct signing ceremony to provide financial assistance for the said project.

	Status/ Details	Progress (%)
Consulting Services:	N/A	
- Name of Consultant(s):		
- Contract Signing Date:		
- Contract Amount:		
- Consultant Period:		
- Starting Date – End Date:		
- Consultant Extension (if any):		
Construction Works:	N/A	
Contract 1		
- Name of Contractor(s):		
- Contract Singing Date:		

## Financial Assistance (FA) Project Fact Sheet (Status as of April 2024)



	Status/ Details	Progress (%)
- Contract Amount:		
- Construction Period:		
- Starting Date – End Date:		
- Construction Extension:		
- Variation Order (VO)		
Contract 2	N/A	
- Name of Contractor(s):		
- Contract Singing Date:		
- Contract Amount		
- Construction Period:		
- Starting Date – End Date:		
- Construction Extension :		
- Variation Order (VO) :		

# 6. Environment and Social Safeguards Procedure (Status as of April 2024)

Stage	Require Documents	Status
Pre-Construction	- Guidelines for preventing environmental and	- Department of Roads MPWT Lao PDR
	social impacts and related supporting	delivered Evidence of Environment/Social
	documents	Safeguards with Certificate IEE issue by
	- Initial Environmental Examination (IEE)	Ministry of Natural Resources and
	- Environmental Impact Assessment (EIA)	Environment (MoNRE) to NEDA on
	- Resettlement Plan	20 November 2023
During Construction	- Monitoring Report on guidelines for	N/A
	preventing environmental and social impacts	
	- Evidence for implementing guidelines to	
	prevent environmental and social impacts.	
	- Annual Report	
Post-Construction	- Evidence for implementing guidelines to	N/A
	prevent environmental and social impacts	



### 7. Project Map



R12 Location Map

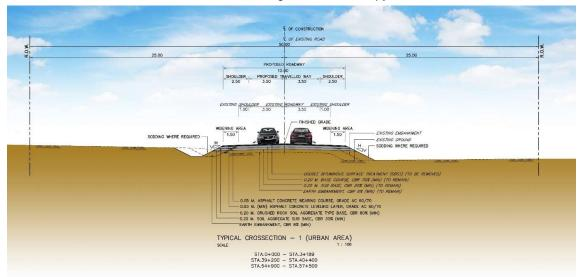


R8, R9 and R12 Location Map



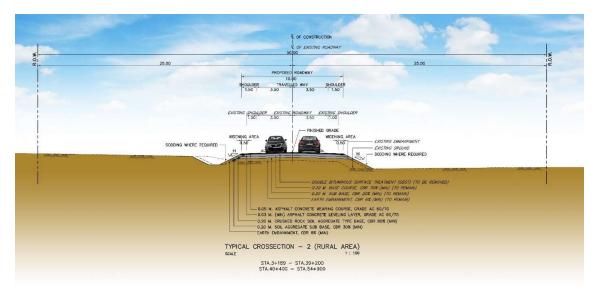
#### 8. Design Considerations and Results for the Project

#### Main Road Design consist of 3 types



Typical Section of R12

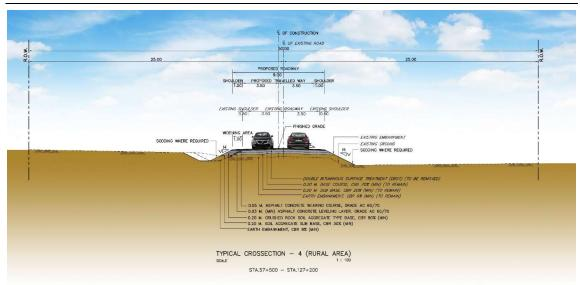
<u>Type 1</u>: Existing Road Type 7/9, Design Type 7/12, Asphalt Concrete Pavement, Shoulder width 2.50 m. (each side) (<u>Used for areas with dense communities</u>)



Typical Section of R12

<u>Type 2</u>: Existing Road Type 7/9, Design Type 7/10, Asphalt Concrete Pavement, Shoulder width 1.50 m. (<u>Used for the flat way with a community</u>)





Typical Section of R12

Type 3: Existing Road Type 7/8, Design Type 7/9, Asphalt Concrete Pavement, Shoulder width 1.00 m. (Used for the rolling terrain with a community)



A Mockup of Rest Area near Nhommalath Intersection





A Mockup of Rest Area near Nhommalath Intersection



Proposed Location of Rest Area near Nhommalath